# **Electronic Red Light Safety Program**

## Program Report for CY 2023



Delaware Department of Transportation Nicole Majeski, Secretary

## Table of Contents

Introduction		2
Executive Summary	<i>.</i>	3
Crash Data Analysis	5	4 - 5
Data Method Techn	ology	6
Supporting Contract	tor	6
Camera Locations		7 - 8
Violations		9 - 10
Revenue / Expenses		11 - 12
Court Data		13
Affidavits		13
Delinquent Fine Pay	ments	13
New Intersections		14
2024 Recommendat	ions	15
Appendix		16
Figure 1:	Total Crashes Per Year	17
Figure 2:	Angle Crashes Per Year	18
Figure 3:	Red Light Running Crashes Per Year	19
Figure 4:	Rear End Crashes Per Year	20
Figure 5:	Intersection Selection Process	21 - 22

#### **Introduction**

In accordance with Section 121 of Senate Bill 200 of the 151<sup>st</sup> General Assembly of the State of Delaware, the Department of Transportation (DelDOT) hereby acknowledges the directive to continue operations of the Electronic Red Light Safety Program on an open-ended basis under specified conditions. For calendar year 2023, the conditions are as follows:

- a.) The program shall continue to use recognized safety and crash criteria in determining whether and where to add any new enforcement locations to this program. Prior to any new locations, the incumbent state senator and representative for the districts in which such locations are proposed, shall be notified prior to installation.
- b.) To assure integrity and propriety, no person involved in the administration or enforcement of this program shall own any interest or equity in the vendor used by the Department to support the administrative elements of the program. Any such person with an ownership or equity interest in such vendor must divest from the ownership or investment no later than ninety days after the effective date of this act. This restriction applies to anyone with either direct involvement in administering or enforcing this program and those in any supervisory capacity above such persons.

DelDOT's number one priority is the safety of all users, motorists, bicyclists and pedestrians on our roads. Our research shows the Electronic Red Light Safety Program (ERLSP) has greatly reduced the combined total number of red light running and angle crashes at red light monitored intersections since its inception. Red light running continues to be a serious traffic safety issue nationwide. According to the Insurance Institute for Highway Safety (IIHS):

- Red light runners cause hundreds of deaths and tens of thousands of injuries each year. In 2021, 1,109 people were killed and an estimated 127,000 people were injured in crashes that involved red light running nationally.
- A 2016 IIHS study comparing large cities with red light cameras to those without red light cameras found the devices reduced the fatal red light running crash rate by 21 percent and the rate of all types of fatal crashes at signalized intersections by 14 percent.
- An IIHS study of urban crashes found that those involving drivers who ran red lights, stop signs and other traffic controls were the most common type of crash (22 percent). Injuries occurred in 39 percent of the crashes in which motorists ran traffic controls.

#### **Executive Summary**

The Electronic Red Light Safety Program (ERLSP) is an electronic monitoring system located at 46 qualifying intersections across the State of Delaware. The current camera locations met eligibility having historically high incidences of red light running related crashes.

The technology for electronic enforcement utilizes a specialized camera, coupled with a traffic signal. The device detects the movement of vehicles into intersections after the corresponding signal display turns red. The camera photographs the violator's license plate to identify the vehicle. Using this information, a violation notice is generated and sent to the registered owner of the vehicle.

Title 21 §4101(d) allows the Department of Transportation and/or the governing body of any city or county to install and operate traffic light signal violation monitoring systems and assess fines accordingly. In 2016, this section was amended to state that in the event cameras were installed by jurisdictions other than the Department of Transportation, that DelDOT must first approve such installation using the same recognized safety and crash criteria used to determine DelDOT's new locations.

Any existing location erected without prior DelDOT approval that fails to meet the safety and crash criteria shall be removed upon end of the contract with the camera operator vendor. In 2019, the City of Wilmington's proposed installations and decommissions list was reviewed by the Department and approved.

In addition, jurisdictions operating an Electronic Red Light Safety Program can only issue right turn on red violations if there is safety and crash data to support it as determined by the Department of Transportation.

All intersections using a traffic control photographic system or other traffic light signal violation monitoring system must adhere to the exact duration of the yellow light change interval. This time-period must be no less than the yellow light change interval duration specified in the design manual developed by the Department of Transportation.

Title 21 exclusively directs DelDOT to identify intersections with high crash incidents as potential candidates for the placement of electronic red light camera systems. In addition, DelDOT must qualify the engineering of any new cameras installed. The Department also manages the contractual obligations of the private company(s) through which the camera systems are installed and maintained, and through which violations are captured, processed, and collected.

Title 2 Transportation, Delaware Administrative Code; Section 1200 Office of Highway Safety, Section 1205, Electronic Red Light Safety Program regulations became effective in 2005, in accordance with Title 21.

#### **Crash Data Analysis**

DelDOT's statewide Electronic Red Light Safety Program (ERLSP) has resulted in significant reductions in crashes, specifically angle crashes, which are typically the most severe types of crashes. Analysis was performed to compare crash data before and after the installation of cameras at all 46 intersections equipped with enforcement technology. Crash data was reviewed for a three-year "before" period and an "after" period beginning following the installation of the cameras. The average "after" period was approximately 17 years for Phase 1 intersections and 7 years for Phase 2 intersections. The following types of crashes were reviewed for the "before" and "after" periods:

- *Total crashes* include all crashes occurring within the vicinity of the intersection.
- *Angle crashes* include right angle crashes, as well as left-turn crashes caused by motorists proceeding through a red light. Crashes caused by motorists turning left on a "permissive" signal indication (i.e., a circular green or flashing red arrow) are not included in this analysis.
- *Red light running crashes* include crashes where a law enforcement officer cited at least one driver for disregarding a traffic signal.
- *Rear end crashes* include crashes when the rear vehicle fails to stop and strikes the front vehicle. This includes rear end crashes that occur at the onset of the yellow and red intervals as well as rear end crashes that occur at the back of a queue of standing vehicles that frequently occur several seconds following the change to a red signal indication.

Crash data was reviewed at the 46 ERLSP intersections to determine the overall change in crashes for the four crash types. The following is a summary of the results:

- *Total crashes* increased by 6% in the "after" period
- *Angle crashes* reduced by 41% in the "after" period
- *Red light running crashes* reduced by 25% in the "after" period
- *Rear end crashes* increased by 10% in the "after" period

As demonstrated by the significant reduction in angle and red light running crashes, the safety benefits of the ERLSP continue to be realized by the traveling public. As the duration of the "after" evaluation period continues to expand, the results of the "before" and "after" studies will become more statistically reliable. As such, DelDOT will continue to monitor crash data at the locations equipped with enforcement technology.

**SEE APPENDIX** for charts detailing the average number of crashes for the four crash types at each of the 46 intersections with enforcement technology.

Additionally, "before" and "after" crash severity rates were compared at the Phase 2 intersections. Crash data by crash type, as reported above and in each previous Program Report, has suggested that more severe crash types (angle/red light running) are significantly reduced, while typically-less-severe crash types (rear end) may see moderate increases as a result of monitoring. Improved crash reporting technology and data availability allow crash severity to be explicitly reviewed for the Phase 2 intersections based on the FHWA's KABCO Injury Classification Scale. **Table I** depicts this comparison for crashes involving each severity category (crashes were classified by the worst-case severity occurring as a result of the crash).

Table I: Before/After Crash Severity Rate Comparison for Phase 2 Intersections	Table I:	<b>Before/After</b>	<b>Crash Severity</b>	y Rate Comp	oarison for I	Phase 2 Intersections
--	----------	---------------------	-----------------------	-------------	---------------	-----------------------

Period	Inter- sections	Data Years	Tetal	Crash Severity <sup>1</sup> Rates per Year							
			Total Years	к	A	В	С	0	U		
Before	16	3.00 48.00		0.04	0.33	2.69	1.08	16.27	1.58		
After	16	6.54-7.10	109.38	0.00	0.09	2.08	1.33	15.08	2.51		
Average Annual Reduction			0.04	0.24	0.61	-0.25	1.19	-0.92			
Percent Reduction				100%	73%	23%	-23%	7%	-58%		

<sup>1</sup>Legend: K: Fatal Injury A: Suspected Serious Injury B: Suspected Minor Injury C: Possible Injury O: Property Damage Only U: Unknow n

The crash severity comparison for the Phase 2 intersections illustrates that the three mostsevere crash categories experienced rate reductions from the "before" period to the "after" period. The three least-severe crash categories did show a moderate increase in crash rate. The following is a summary of the results:

- *Fatal crashes* reduced by 100% in the "after" period
- Suspected serious injury crashes reduced by 73% in the "after" period
- Suspected minor injury crashes reduced by 23% in the "after" period
- *Possible injury crashes* increased by 23% in the "after" period
- Property damage only and unknown severity crashes reduced by 1% (weighted) in the "after" period

#### **Data Method Technology**

In 2010, the Delaware Criminal Justice Information System (DELJIS) implemented a new crash reporting system called E-Crash. In response to E-Crash, DelDOT implemented Crash Analysis Reporting System (CARS). E-Crash generates latitude and longitude coordinates when law enforcement officers identify the location of crashes in the field. These coordinates in addition to other elements and attributes of the crash report are then communicated to DelDOT for inclusion in CARS. This process results in a more accurate method of establishing the location of crashes and provides more complete crash data. Data for the CY 2010 through CY 2023 Program Reports was acquired using CARS to document the crash benefits of the ERLSP. As such, data included during that time period is determined through a more accurate and complete reporting methodology.

As noted above, the new CARS system has resulted in a more complete and accurate crash reporting system. This new system has been in use since 2010 (approximately 13 years) and contains crash data from 2005 through present. Crash data from 2005 through 2009 was migrated from the former crash system into the new CARS system. However, the "before" periods for the first camera installations begin as early as 2001. Therefore, it is not feasible to obtain complete "before" and "after" crash data entirely from the new CARS system. Combining data between the former crash reporting system and the new CARS system may show an increasing trend in overall crashes as a result of the more complete data system. This may instead be the result of a more accurate and complete reporting system. This trend is likely to be more significantly observed in the review of "total" and "rear end" crashes, which are typically less severe compared to "angle" crashes.

#### **Supporting Contractor**

DelDOT operates the Electronic Red Light Safety Program with the vendor, Conduent (formerly Xerox). Conduent has managed the State's program since 2014.

The contract for the ERLSP was renewed in May 2023, and the Department re-selected the incumbent vendor, Conduent. The contractual agreement with Conduent provides for upgrading the camera equipment at all existing monitored locations (this commenced in CY 2023 and is ongoing to date). Also, the addition of new cameras at existing sites and at new locations was included as part of the new agreement and will occur sometime beginning in CY 2024. Information on the sites included in the expansion, selected in accordance with the documented site selection process, are provided in the 2020 Site Selection Report on the ERLSP website.

#### **Camera Locations**

Throughout the State, 102 DelDOT ERLSP cameras are positioned at 46 signalized intersections. The ERLSP has operating agreements with four local jurisdictions – the City of Dover, City of Newark, City of Seaford, and the Town of Elsmere. These agreements allow the Department to place cameras at locations within municipal areas. Base fine revenue collected from municipal violations is passed to the appropriate jurisdiction. Local police personnel review recorded red light running events which occur within municipal areas.

The Department, in conjunction with the Delaware State Police (DSP), administers areas not included within the four incorporated locations. DSP is responsible for reviewing all nonmunicipal violations. The entire list of the Department's red light enforcement camera locations follows:

#### New Castle County:

- Old Baltimore Pike at Salem Church Road/Salem Woods Drive
- Route 2 at Harmony Road
- Route 2 at Red Mill Road/Polly Drummond Hill Road
- Route 2 at Route 41
- Route 2 at Route 7
- Route 4 at Marrows Road
- Route 4 at Route 72
- Route 4 at Salem Church Road
- Route 58/Churchmans Road at Route 1 NB Ramps
- Route 58/Churchmans Road at I-95 Ramps
- Route 58/Churchmans Road at I-95 SB Off-ramp
- Route 72 at Kenmar Drive
- Route 92/Naamans Road at Shipley Road/Brandywine Parkway
- Route 141 at Route 34
- Route 141 at West Park Drive
- Route 273 at Harmony Road/Gerald Drive
- Route 273 at Route 1
- Route 273 at Route 7
- U.S. 13 at Roosevelt Avenue
- U.S. 13 at Boulden Boulevard
- U.S. 13 at Memorial Drive
- U.S. 40 at Eden Square
- U.S. 40 at Glasgow Drive
- U.S. 40 at Governors Square
- U.S. 40 at Route 72
- U.S. 40 at Route 896
- U.S. 40 at Scotland Drive
- U.S. 202 at Route 92
- U.S. 202 at Silverside Road

• U.S. 301 at Summit Village

#### Sussex County:

- Route 1 at Munchy Branch Road/Miller Road
- Route 1 at Old Landing Road
- Route 1 at U.S. 9
- U.S. 13 at Road 40/Redden Road
- U.S. 113 at Route 20

#### City of Newark (Enforced by Newark Police):

- Elkton Road at Route 4
- Route 896 at Route 4

### Town of Elsmere (Enforced by Elsmere Police):

• Route 2 at Dupont Road

#### **City of Dover (Enforced by Dover Police):**

- Governor's Avenue at North Street
- U.S. 13 at Division Street/Route 8
- U.S. 13 at Kings Highway/White Oak Road
- U.S. 13 at Loockerman Street
- U.S. 13 at Roosevelt Avenue
- U.S. 13 at Scarborough Road
- U.S. 13 at Webbs Lane

### City of Seaford (Enforced by Seaford Police):

• U.S. 13 at Tharp Road

#### **Violations**

The violation fine for the ERLSP is \$137.50. This amount is calculated using three components: a base fine of \$75.00, a surcharge of \$37.50, a \$10.00 assessment for the Volunteer Ambulance Company Fund, and a \$15.00 assessment for the Fund to Combat Violent Crimes.

The \$75.00 fee is authorized under Title 21 §4101 (d) (2).

The \$37.50 surcharge originates from Title 11. Title 11 Delaware Code \$4101 requires any fines or fees levied for violations of Title 21 (such as red light camera enforcement violations) include an additional 50% surcharge. In the case of the ERLSP, the additional 50% charge equals \$37.50.

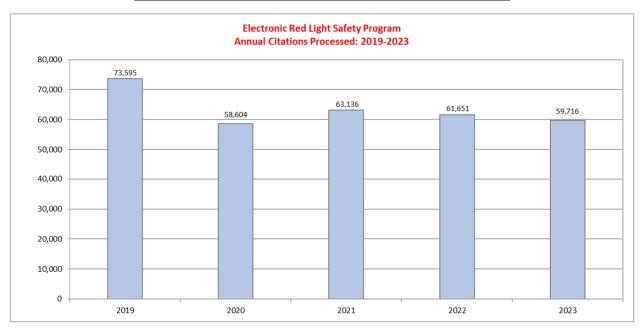
In accordance with 11 Del.C. Section 4101(j), a \$10.00 assessment is placed on all Title 21 violations for the Volunteer Ambulance Company Fund. This assessment became effective in December 2014. All funds collected from this assessment are transferred to this fund.

In accordance with 11 Del.C. Section 4101(h), a \$15.00 assessment is placed on all Title 21 violations for the Fund to Combat Violent Crimes. This assessment became effective in July 2015. All funds collected from this assessment are transferred to this fund.

The 2011 General Assembly passed legislation allowing both the state and municipalities to increase their red light violation base fines to \$110.00. The Department of Transportation has elected not to increase the fine from its \$75.00 base.

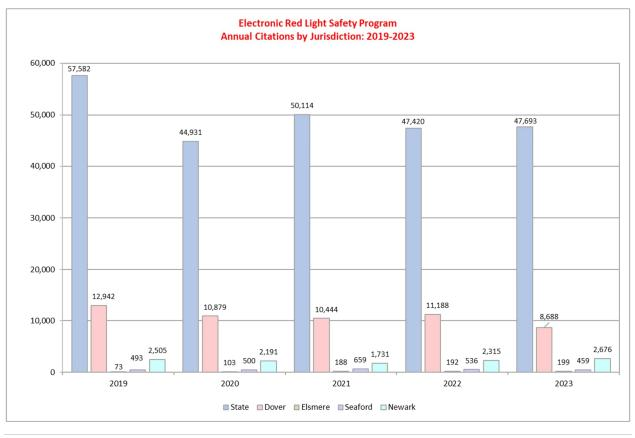
Under the State of Delaware's ERLSP, violation notices are sent directly to the registered owner of the vehicle. Unlike traditional violations cited by a police officer, the camera violations are considered a civil offense and not a criminal offense. Because of this, the violation and fine do not affect the motorist's insurance rate or accumulate points on their driving record. Unpaid violations are subject to restrictions on renewal at time of vehicle registration. If delinquent, the Department increases the fine by \$10.00 for each 30-day period past the event, up to \$30.00 for 90 days.

In calendar year 2023, 59,716 Notices of Civil Violations were issued for red light running. This is decrease of 3.14% from calendar year 2022, when 61,651 violations were distributed.





### Table III: Comparison of Violations from 2019 to 2023 by Jurisdiction



10 | Page

#### **Revenue / Expenses**

Although the ERLSP's priority is safety and not revenue generation, the program does produce more money than it costs to operate. The total receipts collected through the program in calendar year 2023 were \$6,827,053.89.

The table below includes updated numbers for calendar years 2019 to 2020 from what was published in Program Reports prior to 2021. These adjustments are primarily to the "additional expenses" column, which had not previously included the actual expenses paid to the municipalities, Volunteer Ambulance Company Fund, and Fund to Combat Violent Crimes. The updated data reflects higher additional expenses and thus a lower total program net income. Additionally, some slight alterations were made to all data columns due to timing discrepancies in how the data was compiled from the Conduent system versus now being pulled directly from the DelDOT accounting system.

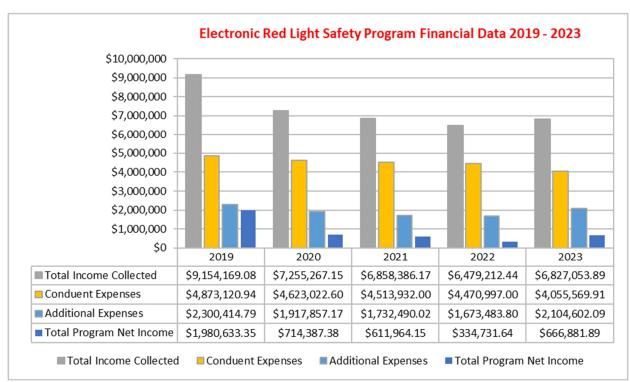


Table IV: Comparison of Revenue/Expenses from 2019 to 2023

CY 2023 Electronic Red Light Safety Program Report											
Comparison of Revenue/Expenses from 2019 to 2023 Combined and by Jurisdiction											
	Total Income	Conduent		Additional		al Program		Total		Expected	
Year	Collected	Expenses		Expenses		let Income	Year	Citations		Income	
2019	\$ 9,154,169.08	\$ 4,873,120.94		\$ 2,300,414.79		1,980,633.35	2019	73,595	\$8	,558,887.50	
2020	\$ 7,255,267.15	\$ 4,623,022.60	\$	1,917,857.17	\$	714,387.38	2020	58,604	\$ 8,279,437.50		
2021	\$ 6,858,386.17	\$ 4,513,932.00	\$	1,732,490.02	\$	611,964.15	2021	63,136	\$7	,102,800.00	
2022	\$6,479,212.44	\$ 4,470,997.00	\$	1,673,483.80	\$	334,731.64	2022	61,651	\$6	,935,737.50	
2023	\$6,827,053.89	\$ 4,055,569.91	\$	2,104,602.09	\$	666,881.89	2023	59,716	\$6	,718,050.00	
	State						Elsmere				
Year	Income	Expense		Net		Year	Income	Expense		Net	
2019	\$ 7,225,180.68	\$ 5,667,848.48	\$	1,557,332.20		2019	\$ 7,802.50	\$ 46,100.50	\$	(36,833.00)	
2020	\$ 5,626,686.87	\$ 5,191,181.92	\$	435,504.95		2020	\$ 10,071.00	\$ 47,036.00	\$	(37,000.50)	
2021	\$ 5,475,170.17	\$ 4,998,952.91	\$	476,217.26		2021	\$ 14,576.50	\$ 49,056.00	\$	(34,479.50)	
2022	\$ 5,166,479.26	\$ 4,879,756.80	\$	286,722.46		2022	\$ 15,123.00	\$ 49,876.00	\$	(34,753.00)	
2023	\$ 5,675,554.90	\$ 5,151,662.50	\$	523,892.40		2023	\$ 15,031.00	\$ 42,982.50	\$	(27,951.50)	
Dover							Newark				
Year	Income	Expense		Net		Year	Income	Expense		Net	
2019	\$ 1,532,868.65	\$ 1,100,077.50	\$	432,791.15		2019	\$ 321,206.50	\$238,611.00	\$	82,595.50	
2020	\$1,283,924.53	\$ 968,251.10	\$	315,673.43		2020	\$ 278, 460.50	\$213,512.50	\$	64,948.00	
2021	\$ 1,113,304.39	\$ 899,405.50	\$	213,898.89		2021	\$ 184,561.11	\$ 171,685.11	\$	12,876.00	
2022	\$ 1,056,135.00	\$ 911,326.00	\$	144,809.00		2022	\$ 192,673.00	\$183,229.00	\$	9,444.00	
2023	\$ 830,515.50	\$ 695,142.00	\$	135,373.50		2023	\$ 247,655.20	\$ 167,475.50	\$	80,179.70	
			Seaford								
		Year Income		Expense		Net					
		2019	\$	67,110.75	\$	126,971.50	\$ (59,860.75)				
		2020	\$	56,124.25	\$	120,898.25	\$ (64,774.00)				
		2021	\$	70,774.00	\$	127,322.50	\$ (56,548.50)				
		2022	\$	48,802.00	\$	120,293.00	\$ (71,491.00)				
		2023	\$	48,785.50	\$	102,909.50	\$ (54,124.00)				

# Table V: Comparison of Revenue/Expenses from 2019 to 2023 Combined and by Jurisdiction

The expenses of the program for Conduent (formerly Xerox) are deducted from the gross receipts prior to the distribution of revenue to our jurisdictions. Additional expenses include DSP, Whitman, Requardt & Associates, LLP (WRA) for engineering support, and refunds – not passed on to the jurisdictions.

For intersections in which revenue does not cover the cost of the cameras and other operational costs, expenses are paid from the State's revenue.

#### **Court Data**

In calendar year 2023, of the 59,716 violations, 509 cases were scheduled for trial. Of these, 473 were upheld by the court and 26 were dismissed. The remaining 10 cases are Pending trial. When appeals do occur, most are settled prior to a court hearing. This is largely due to the quality of evidence collected.

#### **Affidavits**

Under 21 Del. Code §4101 (d) (9), Delaware law permits a registered vehicle owner to divert responsibility for a video offense if another driver was operating their vehicle at the time the violation occurred. If a registered owner identifies another driver as the violator on the affidavit, the identified driver has the same legal options the registered owner had originally – to accept responsibility and pay the fine or to challenge the allegation in Court.

Should the identified driver opt to challenge the allegation, the prosecution must subpoena the registered owner to Court. This allows a judge to hear from both the registered owner and the identified driver as to who may be responsible for the violation.

#### **Delinquent Fine Payments**

For every 30 days that an ERLSP violation remains unpaid after the due date, the fine increases by \$10. After 90 days of non-payment, the fine is capped at \$167.50. The fine becomes delinquent after it is 120 days overdue.

The number of delinquencies in calendar year 2023 was 15,148 out of 59,716 violations processed, totaling \$3,296,513. Currently, there are 124,074 outstanding violations from a 10-year period, totaling \$19,837,564 in outstanding fines due to the Department. Approximately 67% of the violations are from in-state registered vehicles. Maryland tags accounted for 9,782 (8%) of outstanding violations, New Jersey tags equaled 5,608 (5%) of outstanding violations and Pennsylvania tags accounted for 15,011 (12%) of outstanding violations.

If the in-state owner of a vehicle ignores the court-ordered fine, the Division of Motor Vehicle (DMV) puts a hold on vehicle registration renewals.

The Department contracts with Linebarger Goggan Blair & Sampson, LLP for delinquent fee collections. As of December 2023, Linebarger Goggan Blair & Sampson, LLP collected funds for 18,112 violations, totaling \$2,627,141 since assuming responsibility for collections in 2021. A total of \$381,919 was retained by the organization for collection activities.

#### **New Intersections**

As part of its on-going effort to reduce fatal and serious injury crashes at all signalized intersections, the Department continuously evaluates the need for the placement of cameras throughout the state. Intersections selected into the ERLSP are determined as eligible through engineering-based criteria and the analysis of the most recent crash data.

The most important criterion in selecting an intersection is the frequency of angle crashes due to red light running. Another factor includes the intersection's geometry; in other words, whether the physical design of the intersection allows for installation of ERLSP equipment. Once locations are identified, additional analysis such as the use of countermeasures in lieu of cameras, the efficacy of capturing images at approaches, and impacts on other aspects of the intersection's performance is researched. Each of these steps are taken prior to any final recommendations.

At the time of implementation, concurrence from the appropriate Senator and Representative of the District wherein a candidate intersection lies will be requested for installation of enforcement equipment.

The installation of cameras at new intersections is planned for CY 2024 following the required upgrades to the existing cameras.

14 | Page

#### DelDOT CY 2024 Program Recommendations based on CY 2023 Data

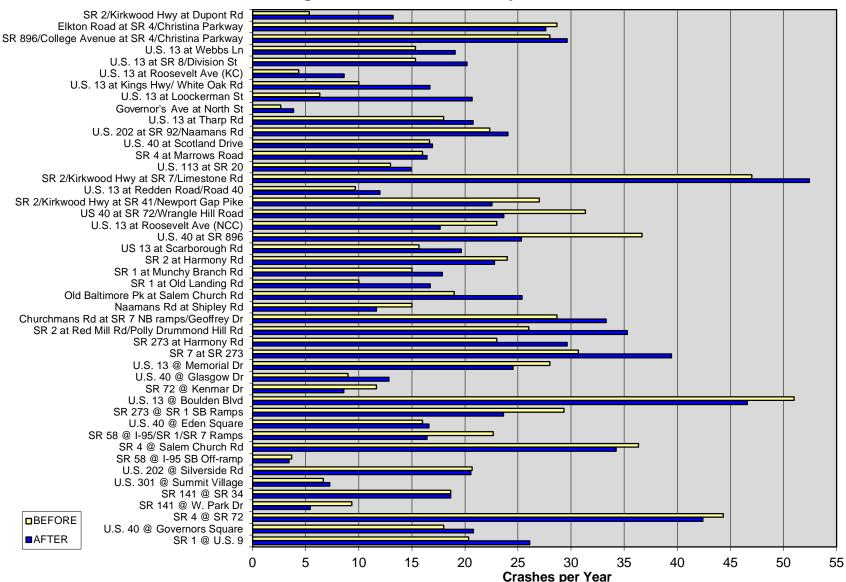
For the past 18 years, the Electronic Red Light Safety Program has demonstrated successful reductions in overall red light running and angle crashes at intersections with red light camera installations. Our primary focus remains on safety, and not the monetary aspects of the program.

#### The Department recommends the following operating strategy for CY 2024:

- Continue a statewide intersection selection evaluation for consideration of expanding the ERLSP to further support the Delaware 2021-2025 Strategic Highway Safety Plan's number one emphasis area reducing intersection-related fatalities and serious injuries.
- Continue to work with our partnering municipalities and law enforcement agencies to make sure their needs are met.
- Continue to analyze crash data to better understand why crashes are occurring and identify ways to improve safety.
- Work with the recently-selected collections firm, Linebarger Goggan Blair & Sampson, LLP to obtain greater efficiency and recoupment of delinquent fines. Continue to pursue reciprocity with other states as part of an effort through the Division of Motor Vehicles for general reciprocity among neighboring states.
- Continue to work with jurisdictions outside of the State's program to ensure compliance with Title 21.

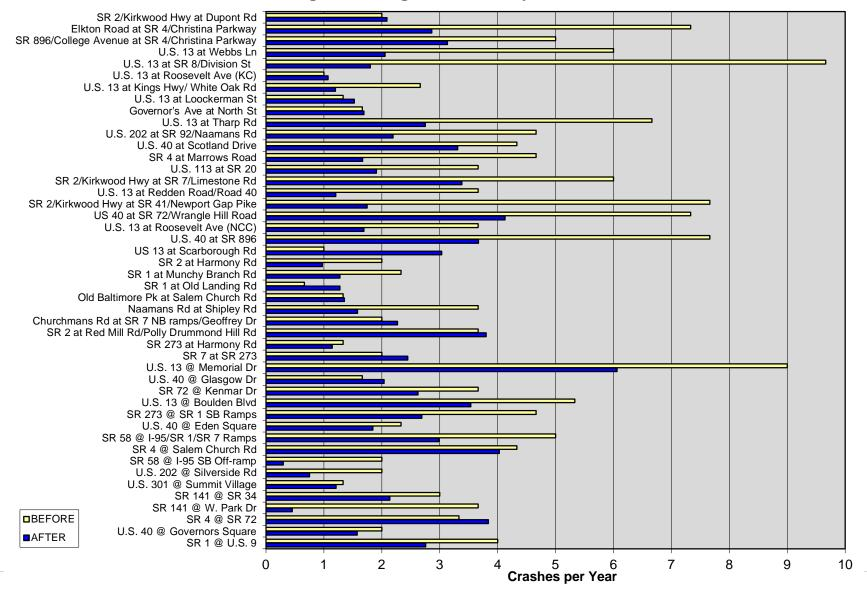
## APPENDIX

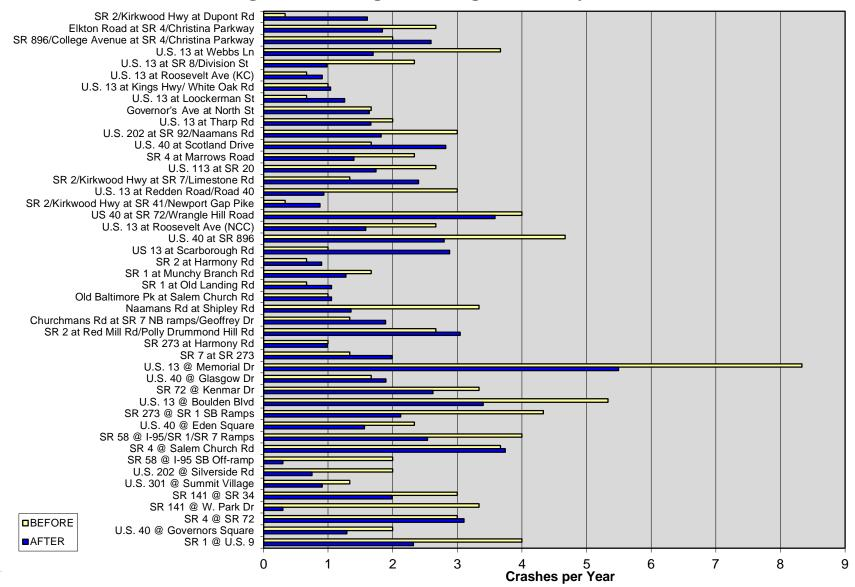
16 | Page



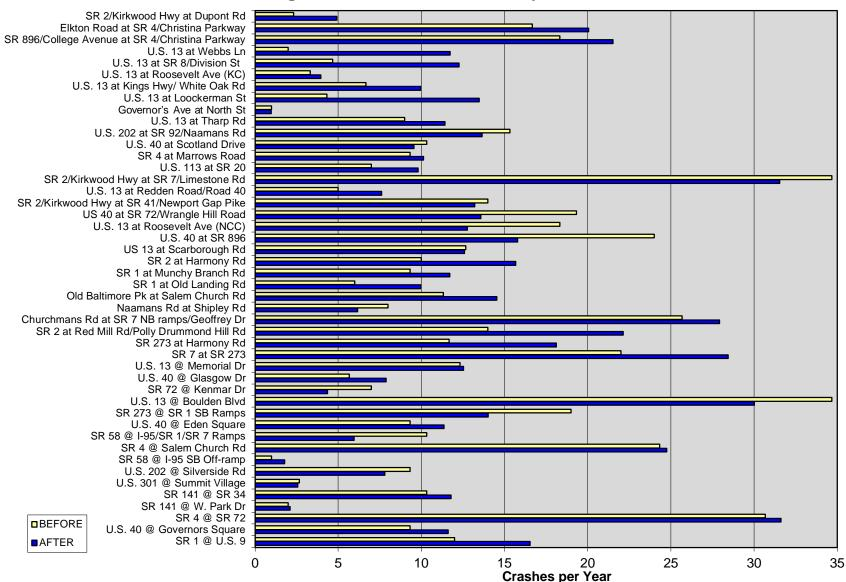
## Figure 1: Total Crashes by Year

Figure 2: Angle Crashes by Year





## Figure 3: Red Light Running Crashes by Year



## Figure 4: Rear End Crashes by Year



## Electronic Red Light Safety Program Intersection Selection Process January 26, 2016

#### Initial Screening

- Intersections are first ranked (highest to lowest) by the total number of red-light running crashes by approach using the most recent five years of available crash data. Summary crash data is used (i.e., individual police reports are not reviewed during this step). This includes existing ERLSP intersections with approaches that are not currently monitored.
- The following intersections are eliminated from further consideration during the current selection process:
  - a) Locations that were eliminated from consideration in prior years due to site constraints (see Step 5 below)
  - b) Locations where remedial improvements were installed during or after the crash study period that would reduce the potential for red-light running crashes (e.g., signal reconstruction or intersection improvements project)
- 3) Cameras are installed on an intersection approach; therefore, the top-ranked intersections (typically intersections with 5 or more red-light running crashes during the study period) identified in Steps 1 and 2 are then re-ranked (highest to lowest) by the highest number of "at-fault" crashes by approach based on a review of police reports.
- The top-ranked intersections are evaluated to determine whether other types of engineering solutions could address the red-light running crashes.
  - a) If the engineering solutions can be implemented in a relatively short time period, they are implemented based on availability of funding and the intersection is eliminated from consideration during the current selection process.
  - b) If DelDOT Traffic determines that the solutions cannot be implemented in a timely manner or may require a capital project, the intersection in question may still be considered for red light camera installation.
  - c) For all intersections under consideration, required yellow change and red clearance interval times are calculated and updated based on DelDOT's revised engineering practices which went into effect as of February 25, 2015 (*Traffic Design Manual - 2015 Edition*

http://www.deldot.gov/information/pubs\_forms/manuals/traffic\_design/index.shtml).

- Site visits are performed to determine whether it is feasible to install and operate ERLSP equipment at the remaining candidate intersections. Factors considered include:
  - a) Compatibility with site conditions/infrastructure



- b) Availability of right-of-way for ERLSP equipment
- c) Availability of clear lines of sight for camera perspectives
- d) Confirmation that no road construction or intersection upgrades that would disrupt the camera system are planned at the intersection in the near future

#### **Final Screening**

- Actual violation data is collected (by the vendor) for the top intersections identified in the initial screening (Steps 1 – 5).
- 7) The violation data is reviewed by DelDOT and compared to each intersection's redlight running crash data and a determination is made as to which approaches should be monitored based on the following:
  - a) The approach with the highest number of crashes by at-fault approach shall be monitored
  - b) Other approaches with a high frequency of red-light running crashes
  - c) High frequency of violations
  - d) Complementary movements (i.e., for approaches where the left-turn movement and the through movement share a stop line, both movements may be monitored)
- 8) In accordance with the authorizing legislation, prior to the installation of cameras at new intersections, the incumbent state senator and representative for the districts in which such locations are proposed shall be notified.